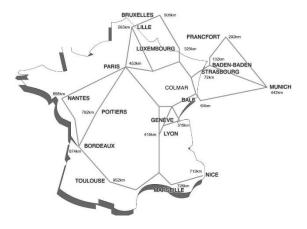


## How to get there?

## By car:

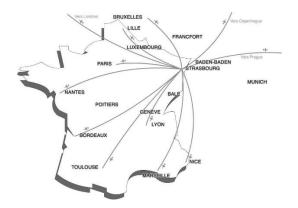
From the motorway A 35: Take Exit Colmar South (or Freiburg). At the first traffic light, follow into the direction "Vieille Ville" and then "Petite Venise".

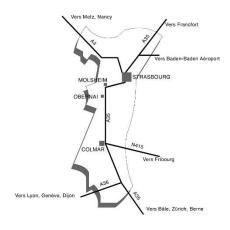
From the RN 83 (Belfort): at the intersection (traffic light) from the main railway station, turn right towards the motorway or from Freiburg. Follow into the direction "Vieille Ville - Petite Venise". From Germany: Take the roundabout in front of Colmar, then take the motorway towards Mulhouse, Strasbourg. Then you will come to the A 35th. GPS coordinates: 48.0740245 7.3591214



## By train:

The taxi stand is located opposite the main railway station, the trip takes about 5 minutes (costs 7-9 €). You can reach the hotel on foot (about 10 to 15 minutes). Walk into the direction "Place du Champ de Mars" and then into the direction of "Petite Venise".





## By plane:

From the Basel-Mulhouse airport: 40 minutes (taxi cost from 85 to 110 €)
From the Strasbourg-Entzheim airport: about 1 hour (the cost of taxi from 95 to 130 €.

